
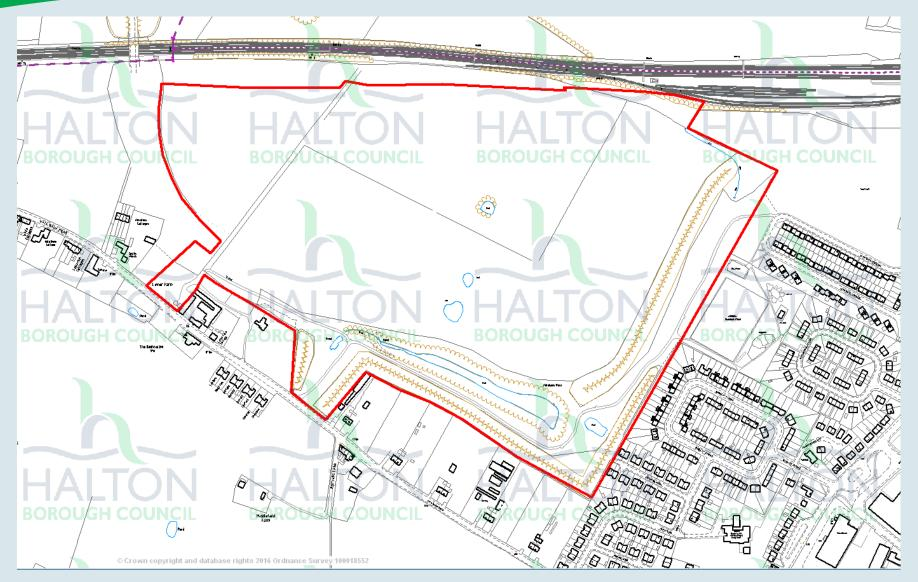


## Development Control Committee 16th May 2016













Application Number: 15/00549/FULEIA

Plan IB: Layout Plan (Phase I)







Application Number: 15/00549/FULEIA

Plan I C: Layout Plan (Phase 2A)





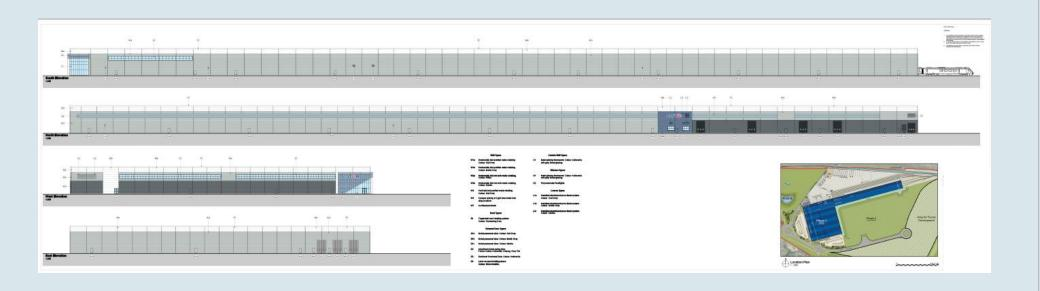


Application Number: 15/00549/FULEIA

Plan ID: Layout Plan (Phase 2B)

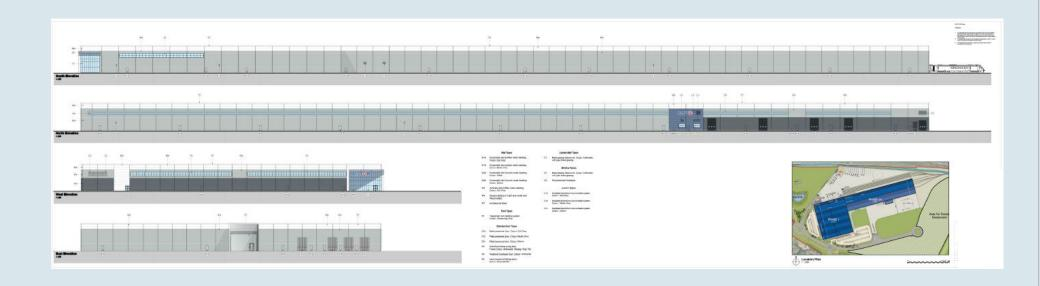




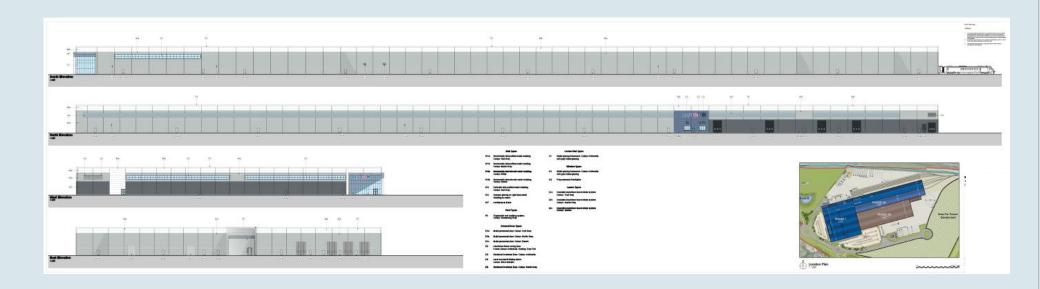


















Application Number: 15/00549/FULEIA

Plan 1H: Rail Connectivity Plan

































Plan IL Photographs (4)



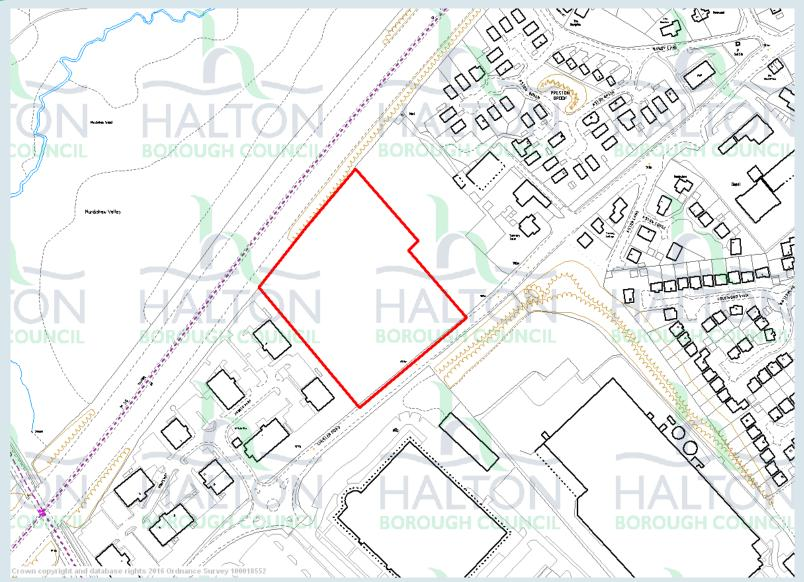




Application Number: 15/00549/FULEIA

Plan IM: Aerial Photograph





Application Number: 16/00024/FUL

Plan 2A: Location Plan













Plan 2C: Proposed Elevations







Application Number: 16/00024/FUL

Plan 2D: Aerial Photograph

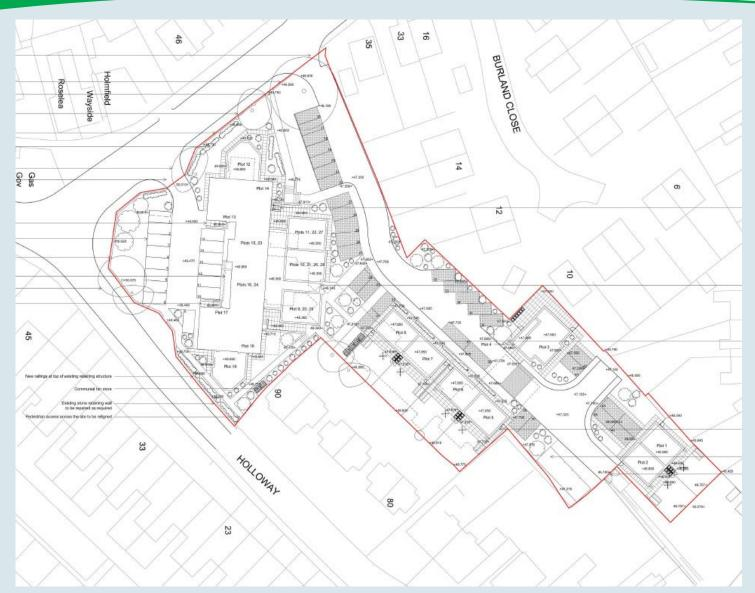




Application Number: 16/00069/FUL

Plan 3A: Location Plan







## **Development Control Committee**













Application Number: 16/00069/FUL

Plan 3C: Proposed Elevations



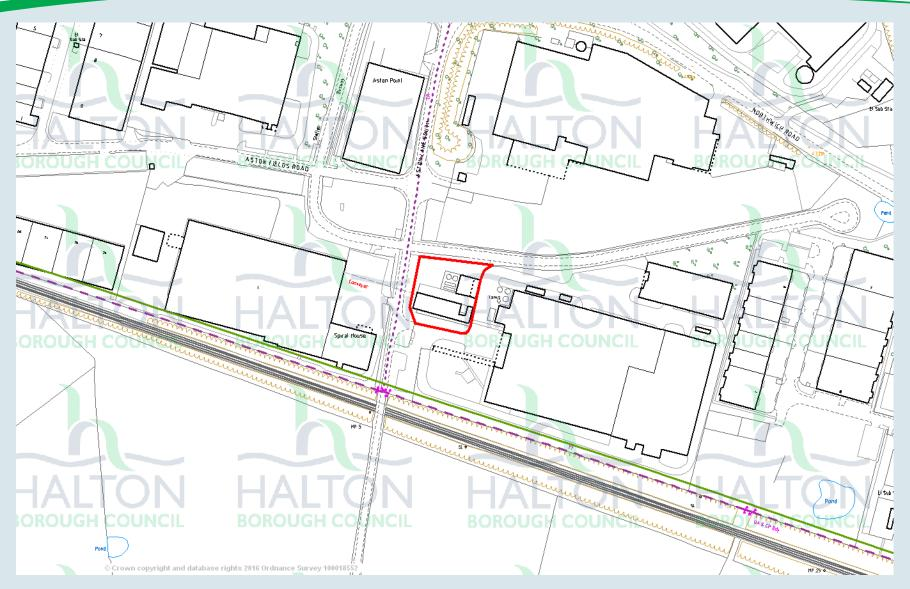




Application Number: 16/00069/FUL

Plan 3D: Aerial Photograph

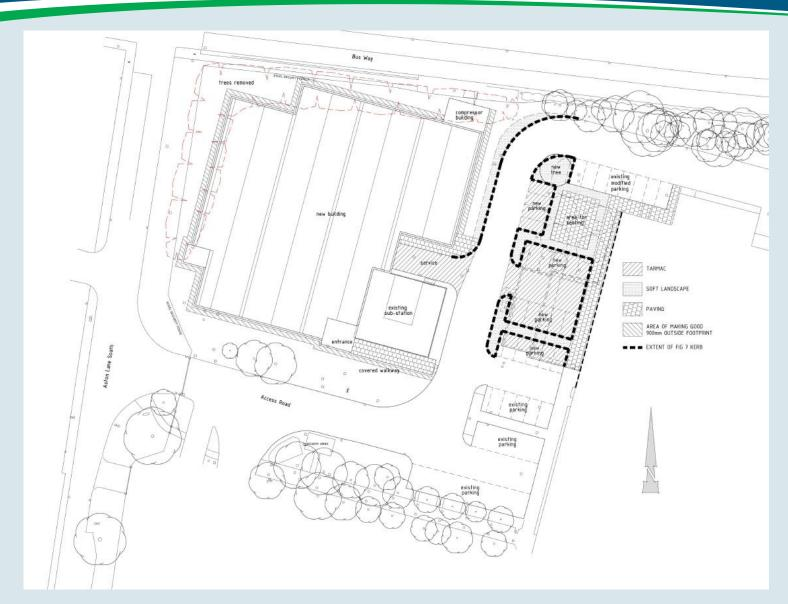




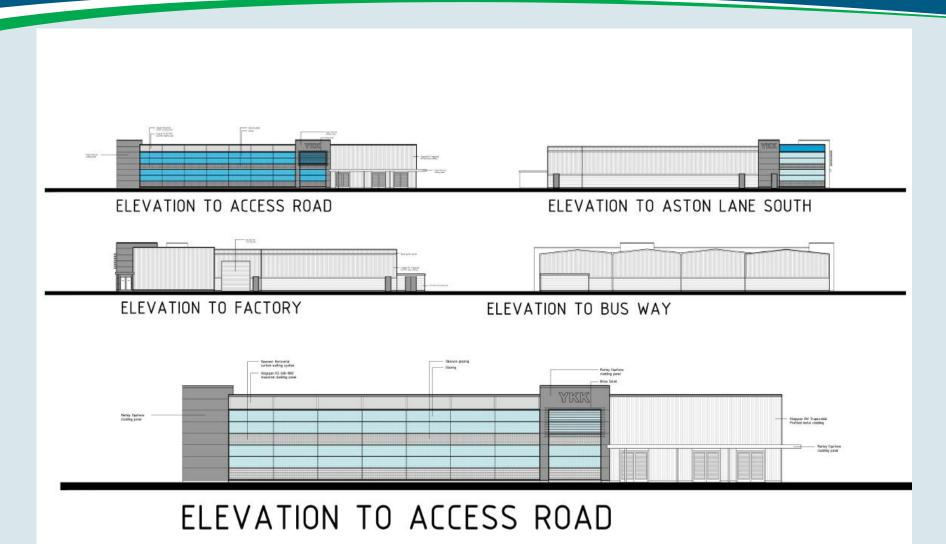
Application Number: 16/00120/FUL

Plan 4A: Location Plan










Application Number: 16/00120/FUL

Plan 4C: Proposed Elevations







Application Number: 16/00120/FUL

Plan 4D: Aerial Photograph